

The GEWEX Core Project Report to JSC-39, 2018 Co-chairs

Graeme Stephens, Sonia Seneviratne (outgoing), Jan Polcher (proposed incoming) Peter van Oevelen, Director IGPO

Outline

- Highlights of Panel Activities
- Upcoming meetings/activities
- GEWEX looking back and going forward





GEWEX was originally launched because GARP failed to provide adequate quantitative understanding of the atmospheric processes that control climate (Pierre Morel, pers comm).

GEWEX was conceived to exploit the new Earth observations coming on line from EOS and it was formulated as a comprehensive research program (observation including new satellite instruments, data analysis and modeling) focused on fast atmospheric and hydrologic processes, in order to pursue the second objective of GARP (Morel, per comm)





The phases of GEWEX and its evolution

What has remained throughout is focus on processes across all scales, a strong emphasis on meaningful observations and on data stewardship, on EO assessments and on linking all this to model development all for the purpose of understanding and predicting the Earth system



ICSU-WMO-IOC Review recommendations (partial)

EARTH SYSTEM PROCESSES ACROSS SCALES Jointly with WWRP

Energy, Water and Carbon Cycles; Fundamental Atmospheric Physics (e.g. Convection); Land-Atmosphere Coupling; Ocean-Atmosphere Coupling; Cryosphere Processes

CLIMATE VARIABILITY, PREDICTABILITY & PREDICTION

Ocean, Land, Cryosphere, Atmosphere & Solar Drivers; Climate Dynamics, Modes of Variability & Teleconnections; Monthly to Decadal Predictability & Prediction

CLIMATE CHANGE AND EARTH SYSTEM FEEDBACKS Jointly with AIMES

Climate Change Forcing & Sensitivity; Climate Change Attribution; Climate Change Projections (Global & Regional) for Mitigation & Adaptation; Abrupt Climate Change; Geoengineering Assessment



WCRP Strategic Plan 2019-2029 (Draft)

1) Understanding the climate system

- 2) Determining predictability on weekly to decadal timescales
- 3) Determining projectability on decadal to centennial time scale

4) Connecting climate science to policy and decision making

The GEWEX Approach is

an integrated approach to quantify links between energy & water and critical Earth System feedbacks that result. The approach involves:

 Stewardship of observations, observing system assessment & definition

Advance process understanding fundamental to hydrological & hydrometeorological apps, weather and to climate change

 Promote improvement in global, regional and process level modeling, in obs analysis and observing system definition

Two Big Science Questions that motivate GEWEX & we are encroaching more & more onto a third

UWhere does the heat go?

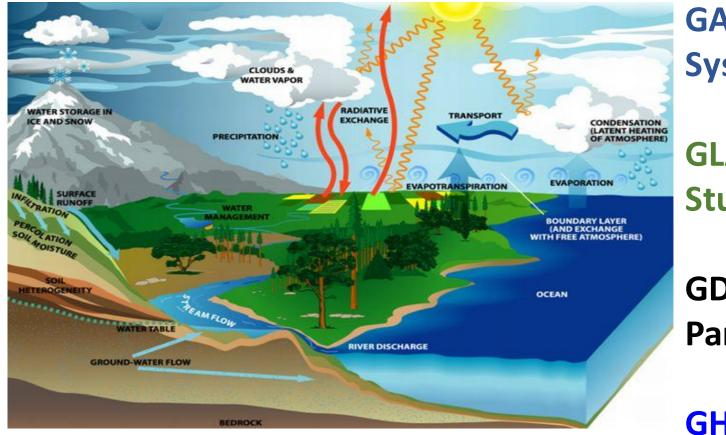
U How is the fresh water on the planet changing?

Where does the carbon go?

3 fundamental 'reservoir' questions



The GEWEX Approach : Fundamentally addresses its goals framed around the activity of its four main core projects and cross-cut projects (like PROES)



The 4 GEWEX Science Questions sit under these bigger, overarching science questions

GASS: Global Atmospheric System study

GLASS: Global Land System Study

GDAP: GEWEX Data Analysis Panel

GHP: GEWEX Hydroclimatology Panel



The GDAP Activities Portfolio



Panel members

Rémy Roca, chair Tristan L'Ecuyer, vice-chair Wouter Dorigo Andrew Heidinger Seiji Kato Christian Kummerow Hirohiko Masunaga Isabel Trigo Claudia Stubenrauch Tianjun Zhou

Invited members

Graeme Stephens, SSG Chair Sonia Seneviratne, SSG Chair Peter van Oevelen, IGPO William Rossow

Gel/ex

« GEWEX » datasets production & Stewardship

Paul Stackhouse Bob Adler Stefan Kinne Carlos Jimenez Caroll Ann Clayson Bill Rossow and NOAA NCEI P Brown and C Kummerow

Surface Radiation Budget Global Precipitation Climatology Project (GPCP) Global Aerosol Climatology Project (GACP) LandFlux Seaflux ISCCP **also now moving into next generation ISCCP** GEWEX Merged and Integrated Product

Ground data network

The PROES initiative grew out of the obs4mipmeeting where it was clear alternative ways ofpromoting observations were needed. PROESseeks to push use of observations in a lesstraditional and less rigid model format to probeprocess understanding. PROES is a bottom-upeffort and the projects vary in size

GDAP - data stewardship, data analysis, data integration & observing system assessment

8335

Cloud & aerosol properties

USW

Consistency; the example of energy and water balance and developing effort in EEI (concept heat- joint GEWEX/CLIVAR)



Radiation and sounders





L'ECUYER ET AL

340 ± 0.5

Surface Flux from various sources



An integrated approach to energy-water-mass consistency based on refined uncertainty characterization – it is now moving toward regional depiction of water and energy balances and this involves even further integration (like ocean heat transport)



Argo



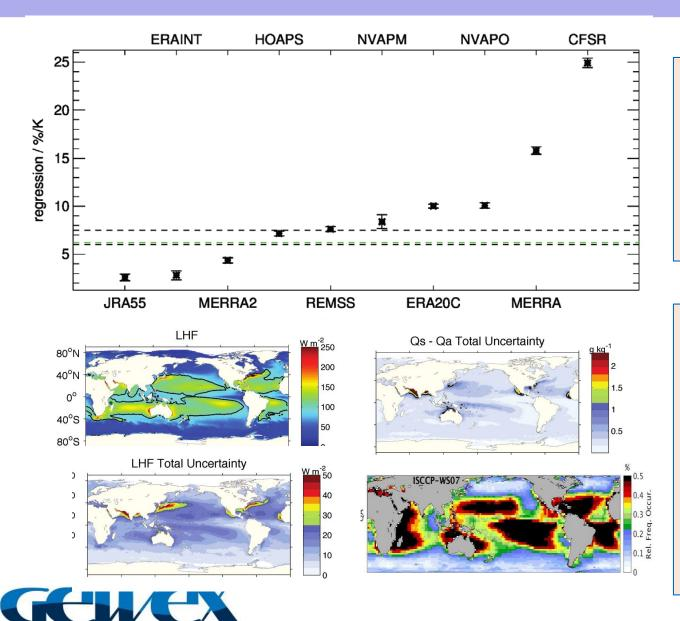
Sea level



Gravimetry



A couple of GDAP highlights and milestones




Water vapor assessment (Schröder et al., 2017)

This underscores the reason why we can't merely rely on re-analaysis as the source of all climate data records.

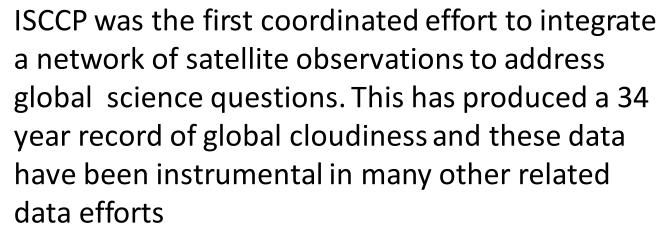
2) Sea-Flux example of integrated error characterization (Clayson et al, ongoing)

The GDAP integrated approach to data analysis and data stewardship provides ways of understanding structural errors properties of key climate data products – in this case the Qs-Qa errors relating to certain types of cloud structures (ie weather states) quantified by ISCCP

ISCCP & ISCCP next generation



Our goestationary satellite capability has evolved considerably being much more capable today, offering the potential of much deeper insights into cloud processes. GEWEX is leading an effort to exploit these capabilities and develop the next generation ISCCP



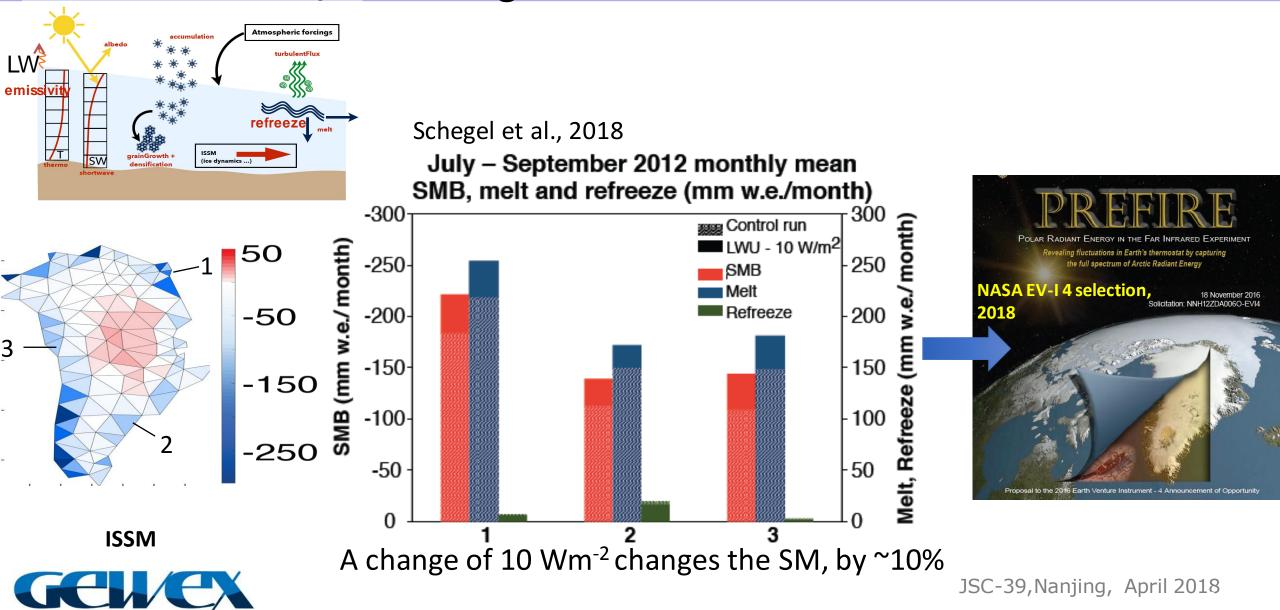
GEO-KOMPSAT-2A AMI (Advanced Meteorological Imager)

- Multi-channel capacity: 16 channels
- Temporal resolution: within 10 minutes for Full Disk observation
- Flexibility for the regional area selection and scheduling
- Lifetime of meteorological mission: 10 years

Bands		Center Wavelength Min(um) Max(um)		Band Width	Resolution	GOES-R	Himawari-8 (AHI)	
				(Max, um)	(km)	(ABI)		
	VIS0.4	0.431	0.479	0.075		0.47	0.46	
	VIS0.5	0.5025	0.5175	0.0625	1		0.51	
	VIS0.6	0.625	0.66	0.125	0.5	0.64	0.64	
VNIR	VIS0.8	0.8495	0.8705	0.0875	1	0.865	0.86	
	NIR1.3	1.373	1.383	0.03	2	1.378		
	NIR1.6	1.601	1.619	0.075	2	1.61	1.6	
	NIR2.2				2	3.35	2.3	
	IR3.8	3.74	3.96	0.5	2	3.90	3.9	
	IR6.3	6.061	6.425	1.038	2	6.185	6.2	
MWIR	IR6.9	6.89	7.01	0.5	2	6.95	7.0	
	IR7.3	7.258	7.433	0.688	2	7.34	7.3	
	IR8.7	8.44	8.76	0.5	2	8.50	8.6	
	IR9.6	9.543	9.717	0.475	2	9.61	9.6	
LWIR	IR10.5	10.25	10.61	0.875	2	10.35	10.4	
	IR11.2	11.08	11.32	1.0	2	11.2	11.2	
	IR12.3	12.15	12.45	1.25	2	12.3	12.3	
	IR13.3	13.21	13.39	0.75	2	13.3	13.3	

2018

Surface mass and energy balance PROES study L'Ecuyer & Schegel with Larour and Nowicki





GASS: Global Atmospheric System Studies

Goal of GASS: to understand the physical processes and their coupling to atmospheric dynamics, particularly those that define the atmospheric branch of the **hydrological cycle**.

Mission of GASS:

- to facilitate and support the international community that carries out and uses observations, process studies, and numerical model experiments with the goal of developing and improving the representation of the atmosphere in weather and climate models.
- to coordinate scientific projects that bring together experts to contribute to the development of atmospheric models.



Xubin Zeng Daniel Klocke



About 160 participants from around 20 countries, including individuals from academia, government agencies, private sector, and international organizations







Xubin Zeng Daniel Klocke

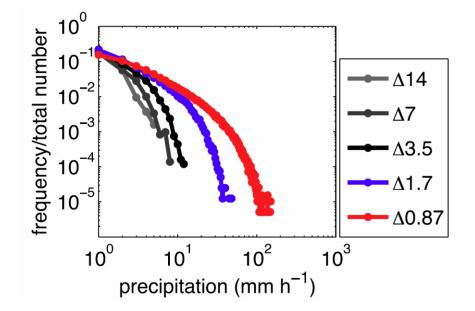


• Six projects have been defined by the community and panel is being formed reflecting these and implementation plans are underway

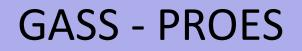
Panel under construction

- We are looking to jointly sponsor these efforts with national interests and other international programs
 - Land temperature and snowpack impacts on sub-seasonal to seasonal (S2S) prediction (using the TPE data over Tibet):
 - Dynamics-physics coupling
 - Joint modeling activity over the Caribbean; and Grey-zone modeling (using the EUREC4A data around Barbados):
 - Fog modeling intercomparison (using the LANFEX data over UK):
 - Modeling the precipitation diurnal cycle (using the ARM data):
 - Constraining drag processes:









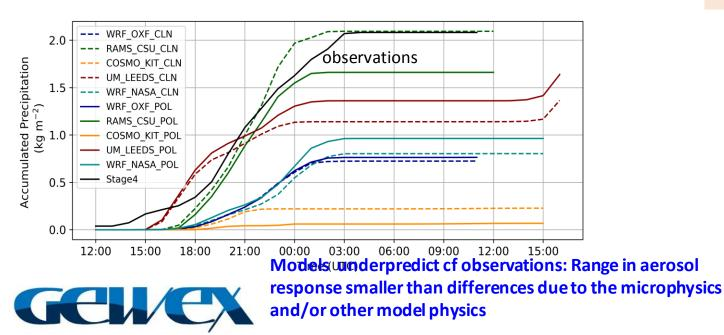
GEL/EX

Existing PROES activities under GASS:

1) GEWEX Process Evaluation Study on Upper Tropospheric Clouds and Convection (UTCC PROES)-Stubenrauch

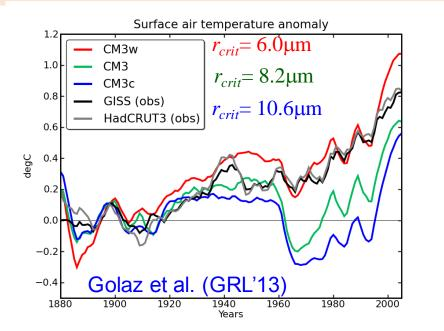
2) GEWEX Aerosol-Precipitation (GAP) van den Heever/ Stier (& works closely with ACPC)

GAP Model Intercomparison



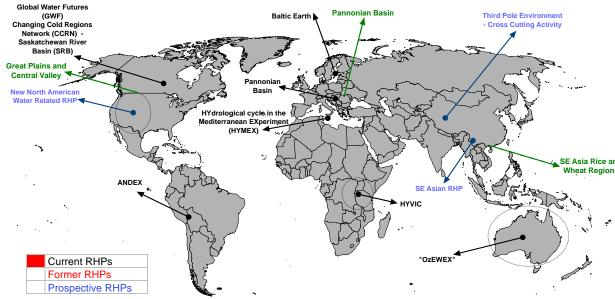
3) Warm rain process study Suzuki, and 6 modeling centers

In a nutshell – this PROES seeks to examine how well models make rain and the nature of model biases– this example shows how rain is influenced by atmospheric thermodynamics in nature but not in models - PROES works with modeling groups to understand why and how fixes might be developed



18

GEWEX hydroclimatology Panel, GHP Co-chairs: Jason Evans and Joan Cuxart



GHP aims to address the GEWEX (and WCRP) Science Questions from a regional and integrated perspective. •Only at the regional scale can the water cycle be addressed from its physical to human and socioeconomic dimensions SE Asia Rice and The Regional Hydroclimate Projects (RHPs) are an essential tool in this endeavour as they bring together various disciplines on water issues. RHPs are foundational to the water GC. •The cross-cut projects allow GHP to propagate knowledge from one region to another and synthesize results at the global scale. They also allow development and testing of applications developed with the new knowledge (actionable science).



Addressing the water cycle from physical to human and socioeconomic dimensions requires a regional perspective

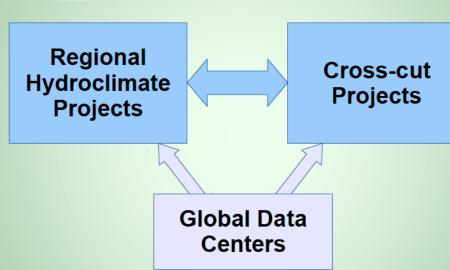
GHP activities are structured around 3 main activities

RHP Active in 4 continents: Europe: HyMEx (2010-2020): High-impact weather events, societal response Europe: Baltic Earth (2016-): Sea and land changes, biogeochemical processes Australia: OzeWex (2015-) Water and energy cycle in Australia Africa: HyVic (2015-2024): Hydroclimatic variability over Lake Victoria basin North America: CCRN (2014-2018): Cryospheric, ecological, hydrological interactions Recently finished: Asia: MAHASRI (2007-2016): Asian Monsoon Eurasia: NEESPI (2004-2015): Northern Eurasian climateecosystem-societal interact.

Europe: *PannEx* (2018?-): Agronomy, air quality, sustainability & water mgnt America: *AndEx* (2019?-): Andes hydroclimate, high impact events, cryosphere...

In discussion: Exploring new possibilities in the Americas and Asia.

GHP Structure



Currently active

•INTENSE (Sub-daily precipitation) (H. Fowler)

Cold/Shoulder Season Precipitation Near 0°C, (R. Stewart / P. Groisman)
INARCH (Mountain Hydrology) (J. Pomeroy)

Proposed

•Including water management in large scale models (R. Harding / J. Polcher)

Potential

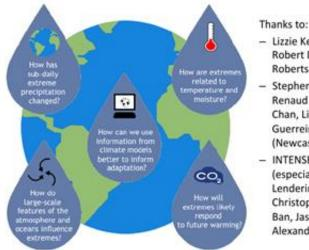
•GDAP integrated product regional evaluation

- •MOUNTerrain (Mountainous Terrain rainfall)
- •Evapotranspiration determination.•Potential CC on "TPE Water Security"



INTENSE – a GHP CC that also connects to the GC and now to GDAP

INTENSE research questions

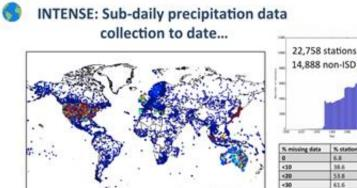





 Lizzie Kendon and team, Robert Dunn, Nigel Roberts (UK Met Office)

- Stephen Blenkinsop, Renaud Barbero, Steven Chan, Liz Lewis, Selma Guerreiro, Xiao-Feng Li (Newcastle University)
- INTENSE partners (especially Geert Lenderink, Seth Westra, Christoph Schär, Nicolina Ban, Jason Evans, Lisa Alexander)

INTENSE: INTElligent use of climate models for adaptatioN to non-Stationary hydrological Extremes (2M€ ERC Consolidators Grant)





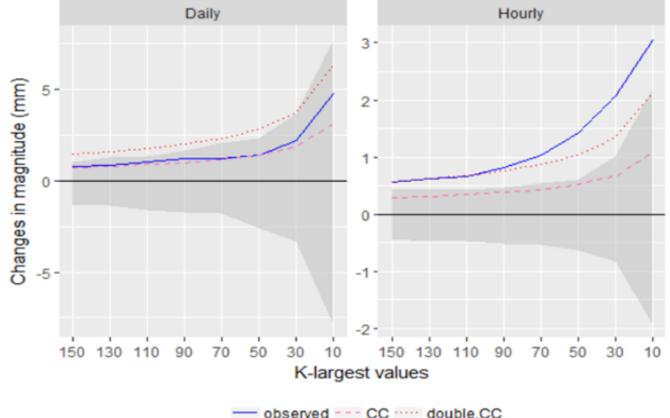
12 15 18 21 24 Years with less than 20 percent missing data

Getting: Spain, Argentina, Ecuador, Columbia, Bahamas, the Philippines, New Zealand, a few stations in Kenva, Tuvalu, the Caribbean, South Africa, Colombia, Fiji, Israel , India, Denmark, Slovenia, Iran, Bangladesh, Russia, Hungary, Czech Republic, China, Uruguay, Vanuatu, Hong Kong, Poland, Vietnam, Mexico



Australia: Changes in magnitude

Changes in magnitude (1990-2013 from 1966-1989)



precision=0.1mm

Guerreiro et al., in prep

Global Land/Atmosphere System Study, GLASS Co chairs: Michael Ek (NCAR/JNT), Gab Abramowitz (UNSW)

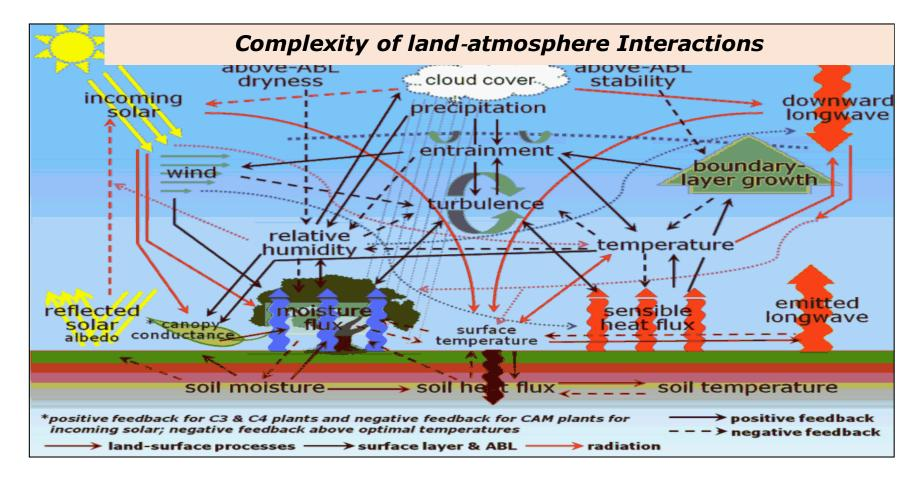


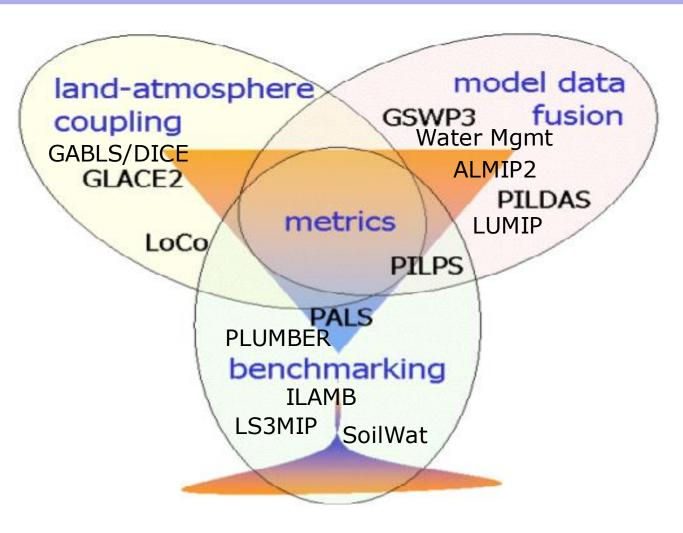
Fig. 3.1. Schematic of the complex interactions between the land surface, atmospheric boundary layer (ABL), and radiation via many variables (temperature, relative humidity, wind and associated turbulence, cloud cover, etc). Adapted from Ek and Holtslag (2004 J. Hydromet., 5, 86-99), courtesy Mike Ek & Kevin Trenberth.



GLASS Structure

The aim of GLASS is to promote community activities that improve:

- 1. our best estimates and the model representation of land atmosphere interaction processes
- 1. our understanding of land/atmosphere feedbacks
- 1. our understanding of the role of land surface in predictability
- To best achieve these aims, GLASS has been structured into three elements:





Headline result from PLUMBER

ISBA SURFEX ISBA SURFEX 3

CHTESSEL

CABLE 2.0 SLI

COLASSIB 2.0

There is an important message here - there is still a need for major improvement in representing the the coupling of land with the atmosphere

Vertical axis: rank of each LSM (black) against the 5 benchmarks, averaged over:

20 Flux tower sites, 4 metrics: bias, correlation, SD, normalised mean error

•On average, LSMs outperform Penman-Monteith and Manabe bucket

•On average, LSMs sensible heat prediction is worse than an out-of-sample linear regression against downward SW radiation

- Manabe Bucket.2 - model - Penman Monteit

JULES3.1 altP

JULES 3.1

•For all fluxes, models are comfortably beaten by out-of-sample regression against Swdown, Tair and RelHum



CABLE 2.0

rank

Ole

2018 Meetings



2018 GEWEX sponsored and related meetings

- AgMIP Meeting, San Jose, CR May 23 27
- GLASS Panel Meeting May 3 May 4 all-day
- 2018 GEWEX International Science Conference May 6 May 11 all-day
- 11th HyMeX Workshop Lecce, Italy May 29 Jun 2 all-day
- 2nd Baltic Earth Conference Jun 11 Jun 15 all-day
- The 15th BSRN Scientific Review and Workshop Jul 16 Jul 20 all-day
- NASA JPL Center for Climate Sciences Summer School 2018 Aug 27 Aug 31 all-day
- 2nd GEWEX Convection-Permitting Climate Modeling Workshop, Boulder, CO Sept 4 -6
- GHP/ANDEX Workshop Santiago, Chili Oct 22 Oct 26 all-day
- UTCC PROES Workshop Oct 22 @ 9:00 am Oct 23 @ 5:00 pm
- 2018 WCRP Workshop: Toulouse The Earth's Energy Imbalance (EEI) Nov 13 Nov 16
- GDAP Meeting Lisbon, Portugal Nov 26 Nov 30 all-day



Extremes and Water on the Edge

2018 GEWEX Science Conference Canmore, Alberta, Canada | May 6-11, 2018

Topics include:

Nexus of water, energy, and food | Climate extremes | Extreme weather | Atmospheric modeling and observations | Land modeling and observations | Global energy and water cycles, Mountain and high-latitude hydrology

450+ abstracts received350 registeredECS workshop - 70applicants, space for 40

Program available





Actions from last year

Ensure a strategy for GASS to ensure its linkage to the modeling centers under way with GASS and its relation to WWRP and with GASS and GLASS relations to WGNE

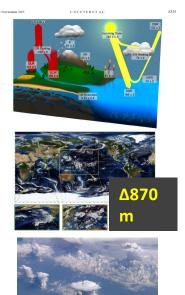
Improve linkages with relevant groups to underpin the GEWEX focus on atmospheric processes and phenomenon (primarily; GAW - aerosols, Cloud GC, FluxNet) (under way – contemplating a GEWEX/GCOS conference, GLASS & FluxNet, GASS and Cloud GC/CFMIP, not yet GAW and aerosol)

GC-Carbon to present the scientific direction and progress in the GEWEX SSG (not done)



GEWEX going forward

- The third phase of GEWEX
 - Phase I build up and organization creation of a structure, regional hydrology
 - Phase II consolidation and the growing involvement in the human influence e on the water cycle
 - Phase III- period of quantitative Earth system understanding (built on foundation set by phases I and II)



Continue to advance an Integrated observing strategy of the Earth system to quantify reservoirs, processes and feedbacks

Maintain involvement with advances in Earth system modeling across scales –resolving critical hydrological processes like atmos convection

Combine process models, Earth system models and observations for in depth process understanding of feedbacks that define our ability to predict the system JSC-39, Nanjing, April 2018



Backups



Phase III: Challenge and the opportunities

Understanding why our climate is changing, and predicting its future, means answering some fundamental questions about heat, water and carbon. We still have much to do on these basic topics

Earth Observing Systems have played and will continue to play a central role in answering those questions and GEWEX has been a leader in this role for WCRP - but progress wont happen in isolation from other observational types, from elementary diagnostics and understanding of processes and from model development.

We are at a point in time where the **paradigm is shifting** – model resolutions are now leap-frogging the native resolutions of almost all global satellite observations.

It is unlikely that we will produce fields of observed variables at km-scale and sub-hourly resolutions such as now being produced by models. Will our analysis systems evolve to provide the energy and hydrological information needed on these scales?






GEWEX Mission: To measure and predict global and regional energy and water variations, trends, and extremes (such as heat waves, floods and droughts), through improved observations and modeling of land, atmosphere and their interactions



Phase III: period of quantitative Earth system understanding



Integrated observing strategies of the Earth system

Advances in Earth system modeling

In depth process understanding

Under construction



2014

PHASE I: 1990-2002 – build up and organization



- International Satellite Cloud Climatology Project (ISCCP)
- Surface Radiation Budget (SRB) Project
- Global Water Vapor Project (GVaP)
- Global Precipitation Climatology Project (GPCP)
- Global Aerosol Climatology Project (GACP)
- Baseline Surface Radiation Network (BSRN)

Modelling

- GEWEX Global Land/Atmosphere System Study (GLASS)
 - Global Soil Wetness Project (GSWP)
- Project for Intercomparison of Land Surface Parameterization Schemes (PILPS)
- GEWEX Cloud System Study (GCSS)

Continental-Scale Experiments (CSEs)

- GEWEX Continental-scale International Project (GCIP)
- GEWEX Asian Monsoon Experiment (GAME)
- Large-Scale Biosphere-Atmosphere Experiment in Amazonia (LBA)
- Baltic Sea Experiment (BALTEX)
- Mackenzie GEWEX Study (MAGS)

International Satellite Land-Surface Climatology Project (ISLSCP)
 Orometeorology

Full uncertainty on key data products needed to quantify water and energy reservoirs were not available. Oversight and important surface network observations also pccurred. Certain energy fluxes at surface were still not developed

Cloud and precipitation data, although short of what was needed were maturing but these still werent fiully exploited in model deveoplment activities (GCSS)

Understanding the coupling to land surface was developing

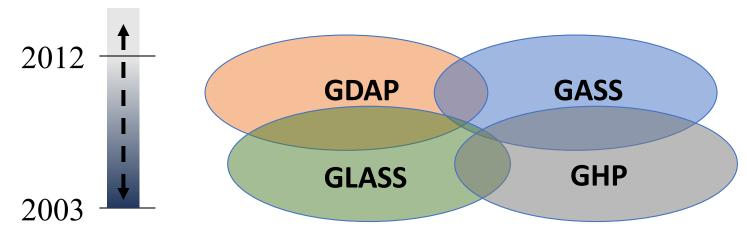
Regional hydrolical research foci was becoming an important guiding framework



2002

19C

PHASE I: 2002-2014 – a period of consolidation and focus on the human dimension of the hydrological cycle



Under construction

- Data products began to mature, data records were growing in length (decadal+) and detailed assessments of capabilities were developed (clouds, ERB,..)
- Gaps in representation of water and energy budgets were being filled (eg LandFlux, Seaflux)
- Regional Hydroclimate Projects began to have impact and science flourished and served as the bedrock for the water GC.
- Process level understanding began to engage modeling activities (e.g. CFMIP)
- GEWEX science questions articulated and implementation plan developed



Phase III: Challenge and the opportunities

Understanding why our climate is changing, and predicting its future, means answering some fundamental questions about heat, water and carbon. We still have much to do on these basic topics

Earth Observing Systems have played and will continue to play a central role in answering those questions and GEWEX has been a leader in this role for WCRP - but progress wont happen in isolation from other observational types, from elementary diagnostics and understanding of processes and from model development.

We are at a point in time where the **paradigm is shifting** – model resolutions are now leap-frogging the native resolutions of almost all global satellite observations.

It is unlikely that we will produce fields of observed variables at km-scale and sub-hourly resolutions such as now being produced by models. Will our analysis systems evolve to provide the energy and hydrological information needed on these scales?



Key science questions in the next 5-10 years

• LAND IMPACT: Explore the impact of the land processes on Seasonal/Drought Prediction, and other high-impact "Earth System events" on society.

Back to basics: GLASS efforts to understand processes, and observe and model them:

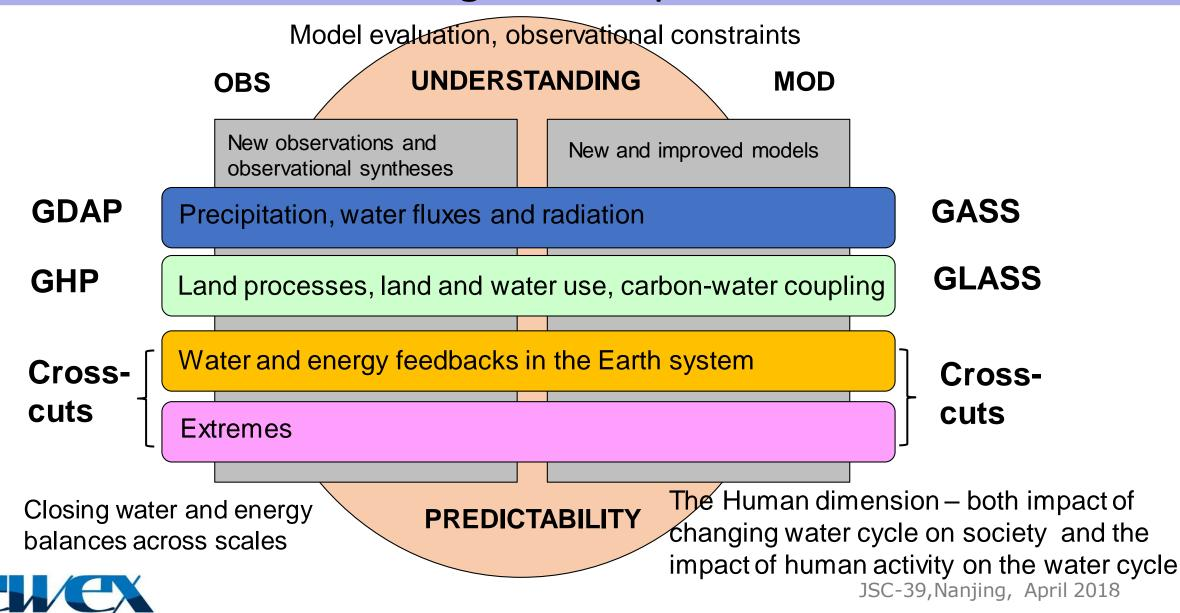
- PLUMBER: Benchmarking land-surface models (LSMs) in uncoupled mode using many fluxnet data sets to thoroughly assess LSM performance. Discuss at GLASS meeting, Canmore, Canada, May 2018.
- LoCo (Local Land-Atmosphere Coupling): Continues to galvanize the land-atmosphere observing and modeling community in terms of new obs/field programs, establishing new useful "coupling" metrics.

How to most effectively improve our Earth System models?

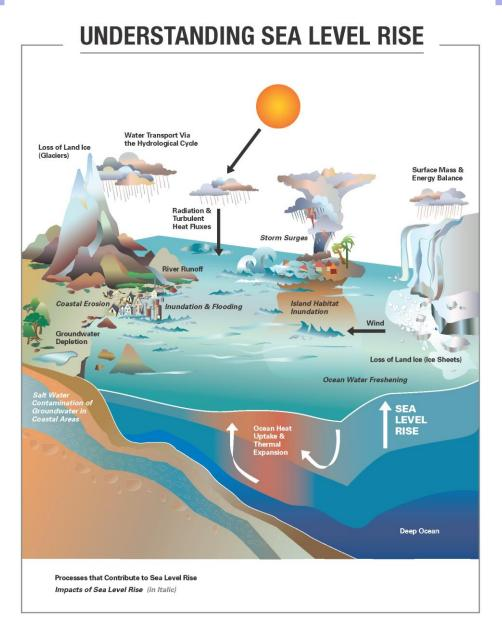
 Hierarchical Model Development (HMD): Component-by-component testing with increased levels of connection, building to a fully-coupled system, with benchmarks of performance at each HMD stage. GLASS-related HMD activities: PLUMBER (land-only), DICE (single column), LoCo (limited-area/regional coupling), etc. Extensive "data mining" effort required for driving/forcing & validation data sets.



The 4 GEWEX Science Questions sit under these bigger, overarching science questions



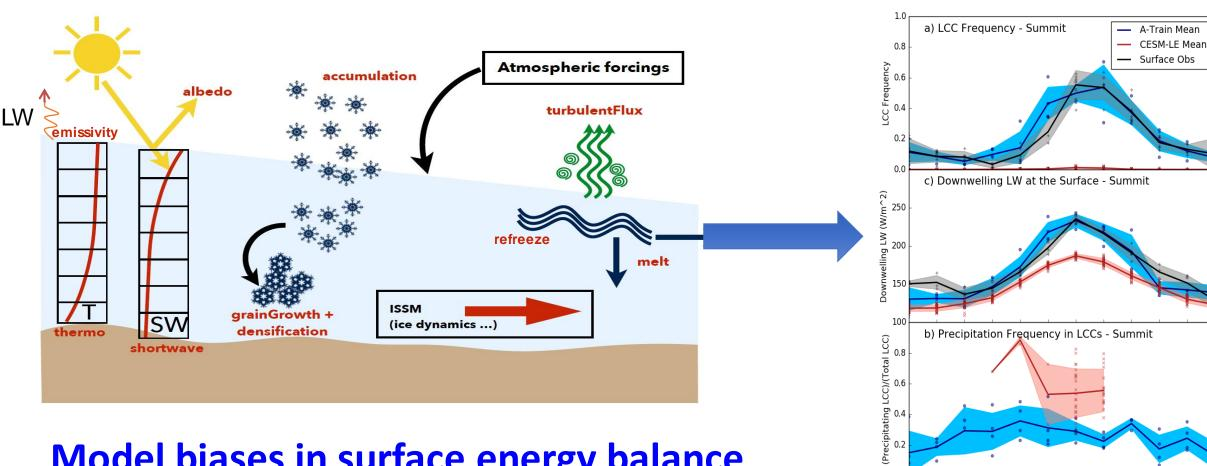
Illustrating the complexity of the Earth system



ESAS2017-2017 Decadal Survey, NRC, 2018



Surface mass and energy balance PROES study L'Ecuyer & Schegel with Larour and Nowicki



Model biases in surface energy balance (and mass balance too) can be substantial



Sep

Aug

Oct Nov

Dec

Feb

Apr

Alignment with WCRP Grand Challenges (GC) and GEWEX Science Questions (SQ)

						–					
	WCRP GC					GEWEX GSQ					
GLASS Projects	Melting Ice	Clouds, Circulation and Climate Sensitivity	Carbon Feedbacks	Weather and Climate Extremes	Water for Food	Regional Sea- Level Change and Coastal Impacts	Near-term Climate Prediction	Observations and Predict- ions of Precipitation	Global Water Resource Systems	Changes in Extremes	Water and Energy Cycles and Processes
PALS			~	~	~		~		~	~	~
PLUMBER				~	~		~		~	~	~
ALMIP2		~							~		~
PILDAS								~	~	~	~
GSWP3				~	~				~	~	~
LS3MIP				~	~			~	~	~	~
Anthro Water		~			~				~		~
LUMIP			~	~	~				~	~	~
ILAMB			~	~	~		~		~	~	~
SoilWat			~	~	~		~		~	~	~
DICE		~		~				~		~	~
LoCo		~		~	~			~		~	~



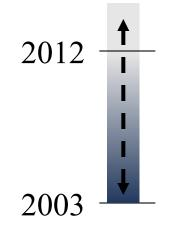
PHASE I: 2002-2014 – the human dimension

PHASE II: 2003-2012 period of information gathering and water resource increasing interaction with the water resource and applications

communities

Objectives

- Produce consistent research quality data sets complete with error descriptions of the Earth's energy budget and water cycle and their variability and trends on interannual to decadal time scales, and for use in climate system analysis and model development and validation
- Enhance the understanding of how energy and water cycle processes function and quantify their contribution to climate feedbacks
- Determine the geographical and seasonal characteristics of the predictability of key water and energy cycle variables over land areas and through collaborations with the wider WCRP community determine the predictability of energy and water cycles on a global basis.
- Develop better seasonal predictions of water and energy cycle variability through improved parameterizations encapsulating hydrometeorological processes and feedbacks for atmospheric circulation models
- Undertake joint activities with operational hydrometeorological services and hydrological research programs to demonstrate the value of new GEWEX prediction capabilities, data sets and tools for assessing the consequences of global changeJSC-39, Nanjing, April 2018





	EARTH SYSTEM PROCESSES ACROSS SCALES	CLIMATE VARIABILITY, PREDICTABILITY &	CLIMATE CHANGE AND FARTH SYSTEM FEEDBACKS	
WMO/IOC GLOBAL CLIMATE OBSERVATIONS, ANALYSES & MONITORING ECVs; Climatologies; (Coupled) Global & Regional Reanalyses; Climate Change Detection	ACROSS SCALES Jointly with WWRP Energy, Water and Carbon Cycles; Fundamental Atmospheric Physics (e.g. Convection); Land-Atmosphere Coupling; Ocean-Atmosphere Coupling; Ocean-Atmosphere Coupling; Cryosphere Processes MCRP CROSS-CUTTING RESS Examples: Regional S Weather an Water O Fate of Is th		EARTH SYSTEM FEEDBACKS Jointly with AIMES Climate Change Forcing & Sensitivity; Climate Change Attribution; Climate Change Projections (Global & Regional) for Mitigation & Adaptation; Abrupt Climate Change; Geoengineering Assessment with WWRP, Future Earth) nd Cities, the future world esheets our? th	WMO/ICSU GLOBAL ATMOSPHERIC COMPOSITION GHG Monitoring; Air Quality Prediction; Atmospheric Chemistry Processes & Modelling
	WCRP WORKING Regional downscaling methods;			

CLIMATE CHANGE ASSESSMENTS AND CLIMATE SERVICES (UNFCCCC, IPCC, GFCS, Copernicus, VIACS,)

Precipitation assessment: Joint IPWG-GEWEX effort

Leads t T. Kubota and H. Masunaga J. Turk and P. Kirstetter A. Beranghi and D.B. Shin	Short description catalogue with summary descriptions; intercomparisons; regime sorted statistics; quality & traceability (including WDAC doc+ FIDUCEO) uncertainty metrics (detection, estimation); intrinsic uncertainty (sensitivity); algorithm limitations; water and energy budgets consistency; regional budgets; ancillary datasets
Masunaga J. Turk and P. Kirstetter A. Beranghi and D.B. Shin	 statistics;quality & traceability (including WDAC doc+ FIDUCEO) uncertainty metrics (detection, estimation); intrinsic uncertainty (sensitivity); algorithm limitations; water and energy budgets consistency; regional budgets; ancillary datasets
A. Beranghi and D.B. Shin	(sensitivity); algorithm limitations; water and energy budgets consistency; regional budgets; ancillary datasets
Shin	
	(description and assessment for robustness)
rom H.J. Kim and G. Balsamo	performance metrics; model scales (spatial and temporal)
C. Kidd and S. Durden	sources (including weather radar where available); calibration and uncertainty characterization of sources, including polarimetric ground radars
in regions R. Ferraro	consistency with other remotely sensed data at weather scales; consistency with reanalysis
F.J. Tapiador	sub-seasonal, seasonal, annual, inter-annual; extremes and the ability to capture them faithfully; correlation with climate indices;
Z. Haddad and G. Huffman	phenomenological assessment (consistency with agricultural indices, etc); latency issues;
thms G. Huffmanf and Z. Haddad	assessment of assumptions underlying the algorithms, including retrievals from ground measurements (physical validation);
tions G. Stephens and V. Levizzani	product sensitivity to satellite constellation configuration; sensitivity to instrument capability and performance, including ground /airborne instrument product sensitivity to satellite constellation configuration; sensitivity to instrument capability and performance, including ground/airborne instrument
	C. Kidd and S. Durden Gin regions R. Ferraro F.J. Tapiador Z. Haddad and G. Huffman thms G. Huffmanf and Z. Haddad tions G. Stephens and V.



- Initiative born of International Soil Modeling Consortium (ISMC) and GEWEX communities
- Aims to improve interactions and integration of soil and subsurface processes in present climate models
- Planning workshop June 2016 in Leipzig, 25-30 people, 2 days:
 - 1. survey representation of soil processes in climate models with emphasis on revisiting the pedotransfer functions used to convert soil information to parameters for modeling (Harry Vereecken and Anne Verhoef)
 - assess the utility of more resolved soil maps, a sensitivity analysis (SoilParameterMIP) to evaluate several climate models using old and new soil maps and parameters (Lukas Gudmundsson, Matthias Cuntz)
 - 3. survey of groundwater database and strategies for incorporating groundwater in climate models (Stefan Kollet, Anne van Loon and Peter van Oevelen)



- Now drafting perspective paper to clarify needs, objectives, future directions of the SoilWat initiative (Sonia Seneviratne, Peter van Oevelen, Gerrit de Rooij, and Dani Or)
- *Initiative 1:* survey already underway
- *Initiative 2 (SP-MIP):* scoping document distributed
- Initiative 3: discussion underway seeking a global groundwater database, historical and current, with the aim of committing contributing countries/monitoring authorities to submit their data to the database and possibly create a global archive of historical groundwater data.
- Second SoilWat workshop planned in 2017 to report progress and discuss processes not addressed in this workshop (e.g. soil and plant processes, human interactions)

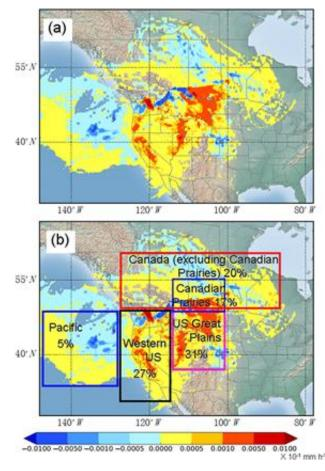


CCRN RHP – Examining extreme events

The Weather Research and Forecasting (WRF) Model was used to simulate this event and was validated against several observation datasets.

The application of a conventional convective/stratiform separation algorithm shows that convective activity was dominant during the early stages, then evolved into predominantly stratiform precipitation later in the event.

The HYSPLIT back-trajectory analysis and regional water budget assessments using WRF simulation output suggest that the moisture for the precipitation was mainly from recycling antecedent soil moisture through evaporation and evapotranspiration over the Canadian Prairies and the U.S. Great Plains.





Li Y, Szeto K, Stewart RE, et al (2017) A Numerical Study of the June 2013 Flood-Producing Extreme Rainstorm over Southern Alberta. J Hydrometeor 18:2057–2078 . doi: 10.1175/JHM-D-15-0176.1



2018 GEWEX Open Science Conference: Extremes and Water on the Edge

Coast Canmore Hotel, Canmore, Alberta, Canada

Pre-Conference Events and Side Meetings

THURSDAY-SATURDAY, 3-5 MAY 2018

Joint Young Earth System Scientists (YESS) and Young Hydrologic Society (YHS) Early Career Researcher (ECR) Workshop: (By Invitation) Orchid and Cougar-Grizzly Rooms

Details are available at: https://www.gewexevents.org/events/2018conference/ecr/

SATURDAY, 5 May

09:00-12:00 PLUMBER-2 Planning Meeting (By invitation) Wolverine Room

 18:30-21:00 Community Event with GEWEX Scientists Canmore Collegiate High School Theatre and Lobby
 Talks by Kevin Trenberth (NCAR), Martyn Clark (NCAR) and John Pomeroy (USASK), followed by a panel discussion and refreshments

SUNDAY, 6 MAY

- 0630-1730 Columbia Icefield Tour (Meet in lobby)
- 0900-1700 CLIVAR/GEWEX Monsoon Panel Meeting (By invitation) Wapiti Room
- 1700-1030 Conference Registration Lobby
- 1900 **Reception** *Wildrose Ballroom*

2018 GEWEX Open Science Conference

Preliminary Program

For details on poster sessions and program updates, see: https://www.gewexevents.org/events/2018conference

MONDAY, 7 N	lay
07:30-09:30	Registration
08:30-10:05	Opening Plenary
08:30	Opening and Introduction – Peter van Oevelen (IGPO) and John Pomeroy (USASK)
08:35 08:45 08:55	Welcome – Honorable Stephen Lucas, Deputy Minister of Environment and Climate Change Canada – Honorable Shannon Phillips, Minister of Environment and Parks, Government of Alberta – John Borrowman, Mayer of Canmore
09:05	Invited Talks The Changing Cold Regions Network—Integrating Disciplines Across Regions to Deliver
09:25	New GEWEX Science Howard Wheater (USASK) Global Water Futures Program and its Science Contributions to GEWEX – John Pomeroy (USASK)
09:45	Extremes and water on the edge: Including the human footprint – Sonia Seneviratne (ETHZ)
10:05	Lightning Poster Talks (followed by coffee break)
11:00-12:30	Morning Parallel Sessions
	 Session 1. Open Session on Water and Extremes Research Session 23A. Land-Atmosphere Interactions and Climate Predictability, Including S2S Prediciton (Continued on Tuesday) Session 9. Energy and Water Budget Closure and Advances in Assessment Techniques
12:30-14:45 12:30-14:45	Poster Session 1 (see conference website for schedule) Lunch (provided in the Concourse)
14:45-16:45	Afternoon Parallel Sessions (followed by coffee break)
	Session 25. High-Resolution Modeling and Resolved/Permitted Convection Session 16. Heat Waves and Heat Extremes in the Past, Present, and Future Climate Session 14. The Mountain Water Cycle
17:15-18:15	Plenary-Extreme Weather in a Changing Climate
17:15 17:35 17:55	Water and Extremes from Space – Jin Huang (NOAA/CPO) A value chain approach to Extreme Earth – Paolo Ruti (WMO/WWRD) Attributing human induced changes in extreme weather – Michael Wehner (LBNL)
18:15	Adjourn

Breakfast and lunch are provided to conference attendees as part of the registration from 7–11 May. Breakfast is served each day at 07:00



February/May 2018

February/May 2018

21



GEWEX

Gel/ex

TUESDAY, 8	Мау
08:30-10:00	Plenary on Extremes
08:30 09:00 09:30	The WCRP Grand Challenge on Weather and Climate Extremes – Lisa Alexander (UNSW) How much information is required to well-constrain local estimates of future precipitation extremes? – Francis Zwiers (Pacific Climate Impacts Consortium) Exploiting the climate archives for meaningful events – Bart van den Hurk (KNMI)
10:00	Lightning Poster Talks (followed by coffee break)
11:00-12:30	Morning Parallel Sessions Session 19. Detection and Attribution of Climate Extremes Session 23B. Land-Atmosphere Interactions and Climate Predictability, Including S2S Prediction (Continued from Monday) Session 7. Cold Regions Earth System Changes, Including Precipitation Occurring Near 0°C
12:30-14:45	Poster Session 2 (see conference website for schedule) and Lunch provided in the Concourse
14:45-16:45	CLIVAR/GEWEX Monsoon Panel Meeting (by invitation) Wapiti Room
14:45-16:45	Afternoon Parallel Sessions
	 Session 18. Addressing the Challenge of Compound Events and Session 26. Documenting Extremes Session 17. Storms and High Impact Weather Session 10. Global Energy and Water Cycles, Clouds and Radiation
17:15-18:15	Plenary – Water and Extremes from Space
17:15 17:35 17:55	Studying Extremes with Satellite Observations: Before, During and After – Jared Entin (NASA) ESA Earth Observing Program and Opportunities for GEWEX – Diego Fernandez (ESA) JAXA Earth Observing Program and Opportunities for GEWEX – Riko Oki (JAXA)
18:15	Adjourn
WEDNESDA	Y, 9 May
08:30-10:05	Plenary on Water
08:30	Climate Change and Mountain Hydrology: Results from the Global Energy and Water Exchanges Project – Roy Rasmussen (NCAR)
09:00 09:30	Integrating human water management into land surface models – Jan Polcher (LMD) Novel approaches for benchmarking – Martyn Clark (NCAR)
10:00	Lightning Poster Talks
11:00-12:30	Morning Parallel Sessions
	 Session 5. Irrigation Hydrology and Session 11. Water Cycle Over the Breadbaskets Session 21. Climate Extremes, Ecosystems and Society: Impacts, Feedbacks and Emergency Risks Session 15A. Land-Atmosphere Interactions and Water Cycle over the Third Pole Region (Continued on Thursday)
12:30-14:45	Poster Session 3 (see conference website for schedule) and Lunch provided in Concourse
14:45-16:45	Afternoon Parallel Sessions (followed by coffee break)
	Session 20. Droughts in Present and Future Climate Session 4. Sub-daily Rainfall Extremes and Session 6. Changes in Rainfall Intensity and Distribution Session 2. Regional Hydroclimate Projects
17:15-18:15	Plenary – Land and Water Use in a Changing Climate
17:15	The NEXUS of Land, Food, Energy and Water: Water Management in Global Models – Richard Harding (CEH)
17:35	Land and water management in Earth System Models: Opportunities and challenges – David Lawrence (UCAR)
17:55	Adjourn
19:30	Conference Dinner (Keynote: Alan Betts)



THURSDAY, 10 May

February/May 2018

monodai,	lo way
08:30-10:05	Plenary on GEWEX Panels
08:30 08:50 09:10 09:30 09:50	GEWEX Hydroclimatology Panel (GHP) – Jason Evans (UNSW)/Joan Cuxart (UIB) GEWEX Data and Analysis Panel (GDAP) – Rémy Roca (OMP/LEGOS)/Tristan L'Ecuyer (UW-Madison) Global Land/Atmosphere System Study (GLASS) – Gab Abramowitz (UNSW)/Michael Ek (NCAR) Global Atmospheric System Studies (GASS) – Xubin Zeng (U. Arizona)/Daniel Klocke (DWD) Discussion
10:00	Lightning Poster Talks (followed by coffee break)
11:00-12:30	Morning Parallel Sessions
	 Session 24. Benchmarking and Metrics Session 3. Evapotranspiration Determination and Session 22. Soils in Water and Climate Models Session 15B. Land-Atmosphere Interactions and Water Cycle over the Third Pole Region (Continued from Wednesday)
12:30-14:45	Poster Session 4 (see conference website for schedule) and Lunch provided in the Concourse
14:45-16:45	Compound Events Side Meeting (by invitation) Wapiti Room
14:45-16:45	Afternoon Parallel Sessions (followed by coffee break)
	Session 8. Modeling for Extremes Session 12. Satellite Observations for Extremes, Water Cycle Processes and Land-Atmosphere Interactions Session13. The Human–Climate-Water Nexus, Climate Change and Water Security
17:15-18:15	Plenary on Land Based Predictability
17:15	Title TBA – Andrew Pitman (TBC)
17:35	On the relevance of diurnal cycle model improvements to represent climate extremes – Gianpaolo Balsamo (ECMWF)
17:55	Confronting forecast models, reanalyses and land surface models with global remote sensing estimates of land-atmosphere coupling – Paul Dirmeyer (GMU)
18:15	Adjourn
Friday, 11 Ma	у
08:30-10:00	Plenary on Early Career Researchers
08:30	Why tracking the Earth's energy imbalance is an imperative – Kevin Trenberth (NCAR)
09:00	Results from Early Career Researcher (ECR) Workshop and ECR Competition Prizes – YESS/YHS
10:15-11:15	New Activities in GEWEX
10:15	A comparison of functional descriptions for estimating hydraulic and thermal properties in land-surface models: implications for the energy and water balance – Anne Verhoef (U. Reading)
10:30	ANDEX, A Hydroclimate Research Program for the Andes and a Prospective GEWEX Regional Hydroclimate Project (RHP) – Germán Poveda (UNAL)
11:15-12:45	Closing Plenary
11:15	Interactions between the water and carbon cycles – Eleanor Blyth (CEH)
11:45	Future strategic directions for WCRP – Guy Brasseur (WCRP)
12:15	The ever increasing importance of international research collaboration in climate sciences – Peter van Oevelen (IGPO)
12:30	GEWEX progress, challenges and opportunities – Graeme Stephens (NASA-JPL)
12:45	Conference Adjourns
12:45-14:30	Lunch provided in Concourse
14:30-17:30	Side Events
	Knowledge Action Network on Extremes Water for Food Baskets and Regional Hydroclimate Projects for the Americas

February/May 2018

JSC-39, Nanjing, April 2018

23